Disaster Situation and Revitalization Efforts Iwaki City Hisanohama Area

Fukushima Prefecture Iwaki Building Office

Location of Iwaki City



[Iwaki City]

Population 326,224

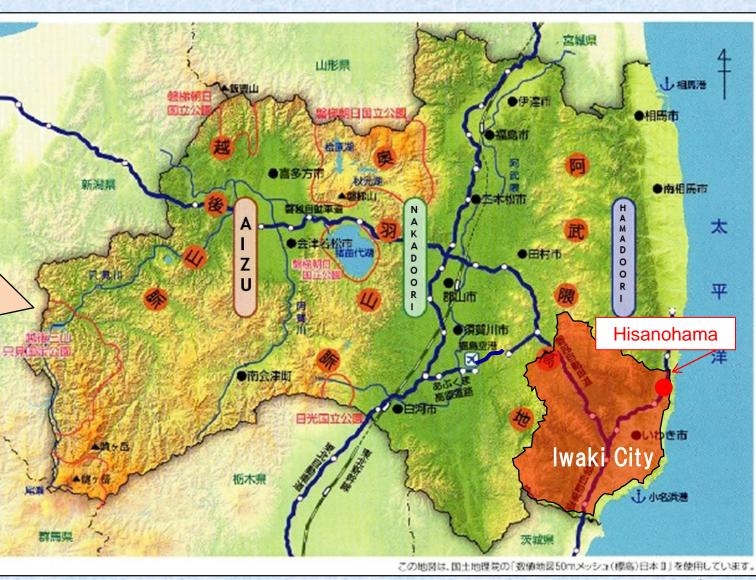
(As of 1/6/2014)

※Source: Iwaki City website

Area

1,231.35km²

※Source: 2013 Iwaki
City Statistics



Disaster Photos [Coast] [2011, March 11th Earthquake]

The government orders residents to stay indoors

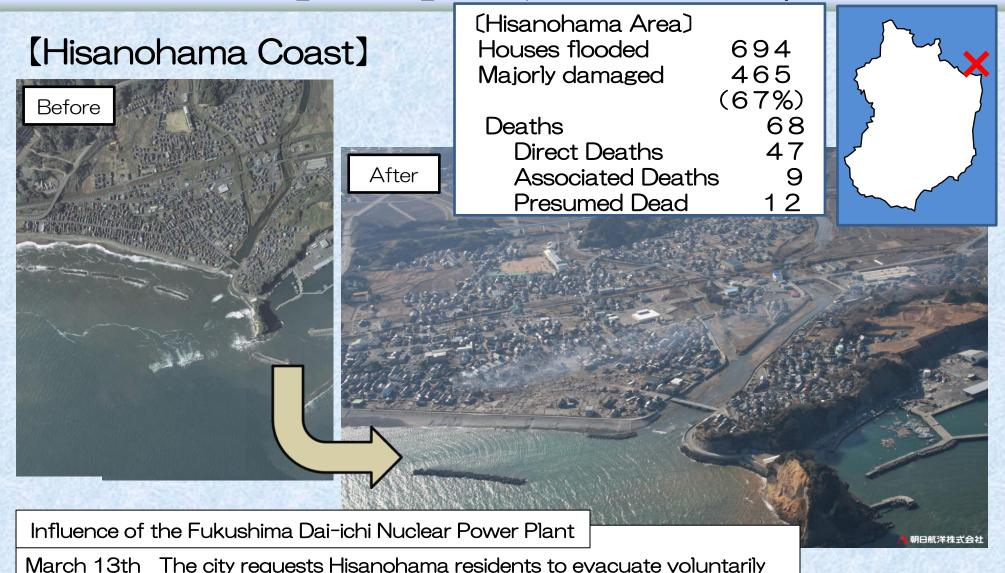
The government lifts order to stay indoors

The government makes efforts to aid voluntarily evacuation

March 15th


March 25th

April 22nd



2

Disaster Photos[Coast][2011, March 11th Earthquake]







Disaster Photos [Coast] [2011, March 11th Earthquake]

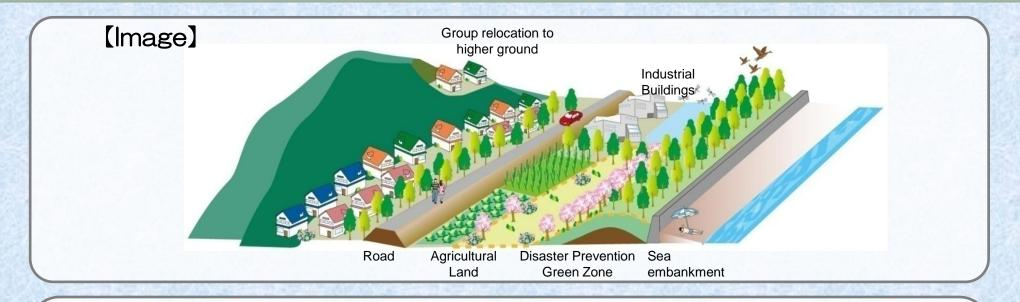


Bridge Abutment Collapses, Hisanoma Prefectural Road

Emergency construction completed (May, 2011)



[Revitalization Efforts] Basic Tsunami Defense



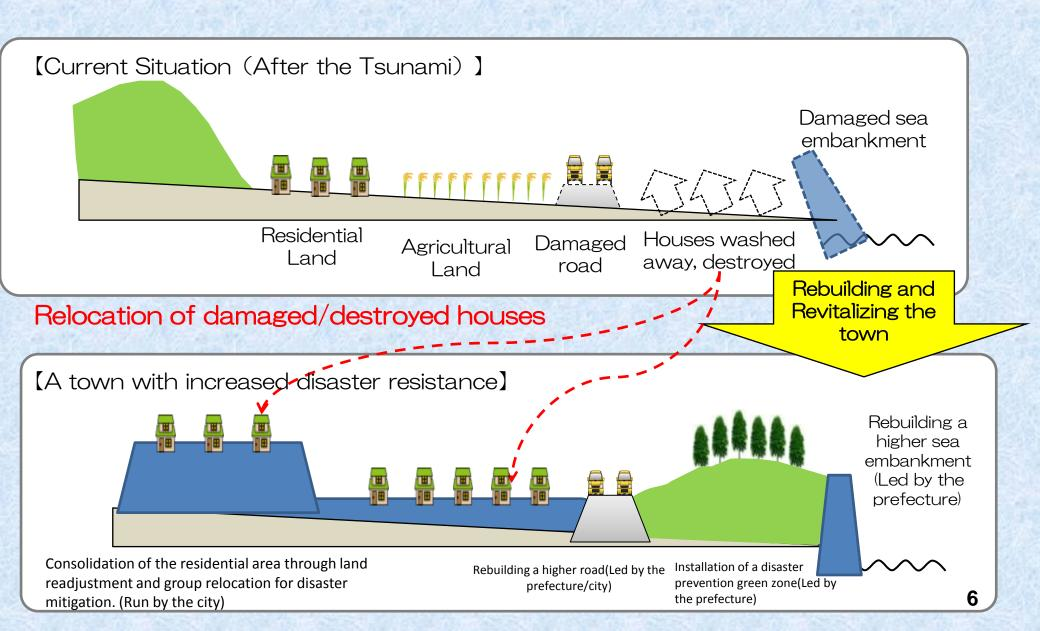
(1) Tsunamis that occur every few decades or centuries (Frequent Tsunamis)

Installation of shore protection facilities(including sea embankments) in order to protect all human life, and resources

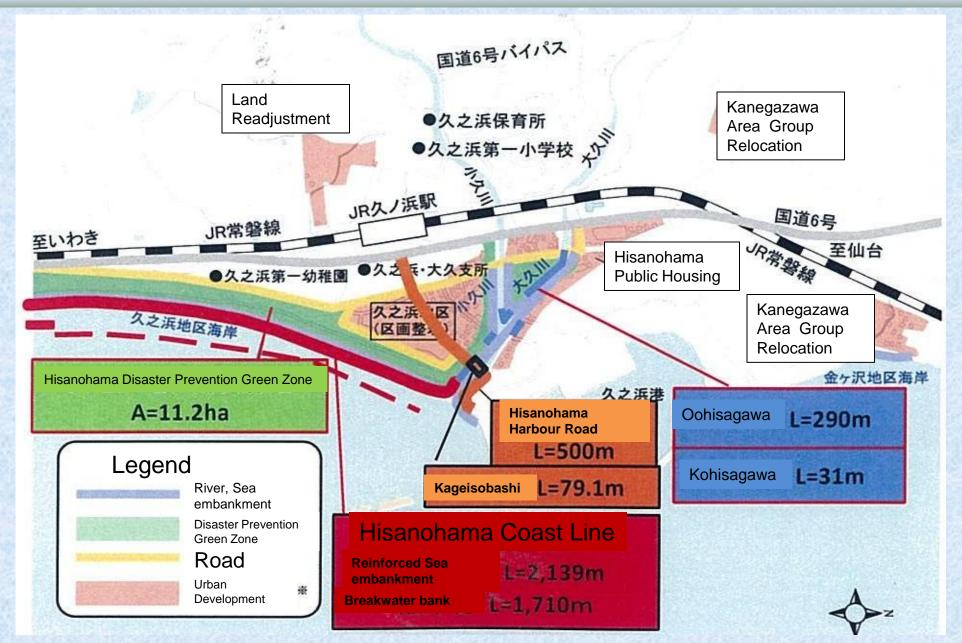
(2) Largest Class of Tsunami that occur once every thousand years

With the evacuation of citizens at the core of the plan, installation of structural measures including shore protection facilities(e.g. sea embankments), roads used for evacuation routes, disaster prevention green zones, along with non-structural measures including disaster drills, disaster prevention education, and hazard maps to provide a multi-defense resulting in comprehensive tsunami protection, and disaster reduction measures.

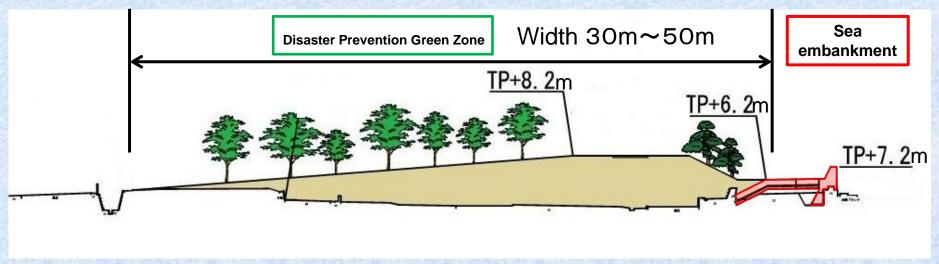
[Revitalization Efforts] Rebuilding the town



[Revitalization Efforts] Top view



[Revitalization Efforts] Cross-section





[Revitalization Efforts] Local efforts

OWorkshops held, Opinions of locals reflected in planning OLocal primary school students take part in planting acorns OTrial planting of black pines





[Revitalization Efforts]

