Steps for Revitalization in Fukushima

< March 28, 2018 >







The Great East Japan Earthquake occurred on March 11, 2011 at 14:46. Centered off the Sanriku coast in North Eastern Japan, its magnitude was a record high of M9.0, measuring a 7 on the JMA seismic intensity scale. Heavy shaking resulted in a large tsunami that struck a wide area along the coast.

Disaster status after the earthquake and tsunami

<Disaster status in Fukushima Prefecture> As of 2018.3.12

Deaths: 4,051

(This number includes 2,222 disaster-related deaths(X)

Missing: 2

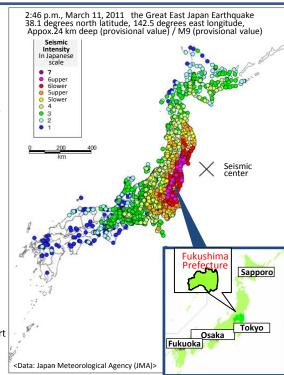
(※)Disaster-related deaths are not caused directly by the disaster, but occur afterwards due to indirect causes including stress and decline in health from living as evacuees.

Cost of damage in Fukushima Prefecture As of 2012.3.23

- ◆ Reported cost of damage for public works facilities: **About JPY 316.2 billion**
- Reported amount of damage on agricultural, forestry and fishery facilities: About JPY 245.3 billion
- ◆ Reported amount of damage on educational facilities: About JPY 37.9 billion
- ◆Total of reported amount of damage on public facilities: About JPY 599.4 billion

*Areas under the jurisdiction of the prefectural government: for the 30km radius surrounding the Fukushima Daiichi Nuclear Power Station (F1NPS), damage costs were estimated based on aerial photographs.

*Areas under the jurisdiction of municipalities: Excludes approximate cost of damage for a part of Minamisoma City and 8 municipalities located in the Futaba area. [Data] Land Rehabilitation & Development Group, Fukushima Restoration & Revitalization Headquarters for Great East Japan Earthquake





Agricultura A drainage facility



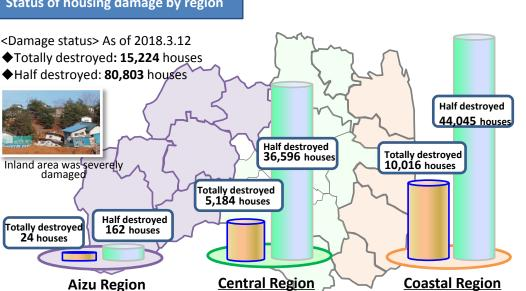
Iwaki City

in Soma City

Shirakawa-Toba line

Iwase Agriculture High School in Kagamiishi Town

Status of housing damage by region





caused by Tsunami



Status of housing damage (Ukedo district, Namie Town)

Fukushima Prefecture disaster situation – Evacuation





The number of evacuees peaked in May 2012 at 164,865 and has since decreased, but as of March 2018 roughly 50 thousand people are still under evacuation. Most of the evacuation orders issued to the evacuation-designated zones (excluding the Difficult-to-Return zones) have been lifted. Additionally, the Difficult-to-Return zones have been recognized in the story for Reconstruction and Revitalization for Special Zones. Accordingly, reconstruction and revitalization in the evacuation-designated zones are already showing steady progress with remediation and construction underway.

Areas to which evacuation orders have been issued in the wake of nuclear power station (NP5) accident

[2011.3.11]

- Evacuation order was issued for 3 km radius zone from the Daiichi NPS.
- On the same day, indoor evacuation was issued for 10 km radius zone.

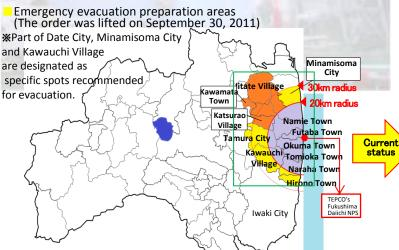
[2011.3.12]

- ◆Evacuation order was issued for 10 km radius zone from the NPS.
- ♦On the same day evacuation order was issued for 20 km radius zone.
- ◆Evacuation order was issued for 3 km radius zone from the Daini NPS.
- ◆Evacuation order was issued for 10 km radius zone on the same day.

[2011.4.22]

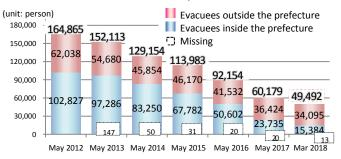
Evacuation-designated areas (Restricted areas)

Deliberate evacuation areas

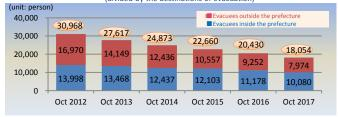


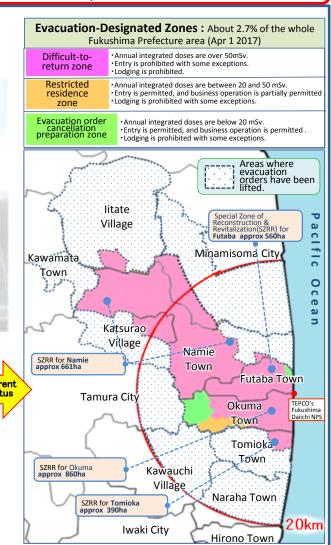
Transition of evacuees :Earthquake, Tsunami, NPS accident

Fukushima Prefecture



◆Registry of evacuee children under the age of 18 (divided by the destinations of evacuation)





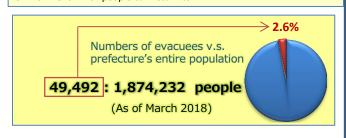
◆Approved plans for the Reconstruction and Revitalization of the Special Zone

Following the revision of the Act for Special Measures for the Reconstruction and Revitalization of Fukushima (May, 2017), the national government was able to designate special zones for reconstruction and revitalization(SZRR).

Plans by the following municipalities were recognized by the national government in the Plans for Reconstruction and Revitalization for Special Zones which stipulated SZRR.

Futaba Town(Sep 15 2017), Okuma Town(Nov 10 2017) Namie Town(Dec 22 2017), Tomioka Town(Mar 9 2018)

The revised act will concentrate on carrying out decontamination and infrastructure development of the designated zones in order to create an environment which people can return to.



Reconstruction of the livelihood of disaster-affected citizens





In order to provide stable housing for disaster-affected citizens, including evacuees, Fukushima is in the process of installing disaster public housing. The Prefectural Government is responsible for 'revitalization public housing' targeted towards nuclear evacuees and is currently planning to build a total of 4,890 units.

Reconstruction of housing environment

Housing environment of disaster-affected citizens

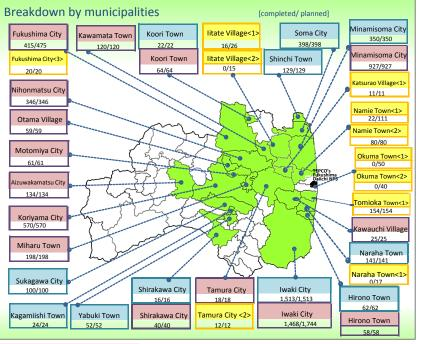
(As of 2018.2.28)

Temporary housing units built	13,309 units (2,115 units have tenants)
Temporary housing units built	4,748 units in the prefecture
Housings reconstructed	24,295 cases (vs 34,955 application, 69.5% progress)

Developmental situation of disaster public housing

(As of 2018.2.28)

Classification	Units Planned	Applicable	Completed
For earthquake and tsunami affected people	2 807	For earthquake and tsunami affected citizens	2,807(100%)
For nuclear disaster evacuees (Revitalization Public Housing)	4.890	For evacuees from evacuation areas	4,503 (92%)
<1> For returnees	369	For evacuees from evacuation areas	203(55%)
<2> For returnees or For people moving in	147	•For evacuees from evacuation areas •Voluntary evacuee •New comers	92(63%)
<3> For household raising children	2(1	Household raising children aged 18 or under (voluntary evacuees)	20(100%)



Temporary housing units for evacuees

Evacuees from evacuation areas are available until March 31 2019.

- ♦The whole area: Tomioka Town, Okuma Town, Futaba Town, Namie Town, Katsurao Village and litate Village ♦Part of the area: Minami Soma City (Odaka district, etc.), Kawamata Town (Yamakiya district) and Kawauchi Village (Shimokawauchi Kainosaka and Hagi district).

Elementary and Junior High Schools to be resumed in local communities

Due to the aftermath of the nuclear power accident, Odaka district of Minamisoma City and Naraha Town were forced to run elementary and junior high schools in Kashima district and Iwaki City respectively. In 2017, they returned to their towns and resumed school operations for

the first time in six years. In April 2018 local schools are set to resume in the five municipalities: Yamakiva district in Kawamata Town, Tomioka Town, Namie Town Katsurao Village and litate Village. The prefectural, municipal and national governments are united in their efforts to continue positive school development.



ceremony in Odaka district

Fukushima Prefectural Futaba Medical Center-affiliated hospital to open

In April, 2018, a hospital affiliated to Fukushima Prefectural Futaba Medical Center will be opened in Tomioka Town. The hospital will provide 24/7/365 emergency medical services and will facilitate home medical checks and nursing care upon request from regional medical institutions.

From a medical capacity it will also support the development of an environment where regional residents can live with a peace of mind; an environment where people engaged in the reconstruction projects can work without concern; and an environment where business entities can advance without





Apr 23, 2018

Police activities to protect the safety of affected people

After the disaster, support was received from police officers all around the country. Police have continued efforts to protect evacuees and ensure their safety, including patrols of the disaster affected areas, temporary housing, and recovery public housing.

So far, operation of police facilities have resumed one by one in response to the regional situations with regard to lifting or preparation of lifting evacuation orders.



Introduced an app to support returnees

Providing useful information for those living in evacuated areas and nearby municipalities. New functions are added in Dec 2016.

- · Showing new information of municipalities · Search information of facilities and events
- · Route guidance to destinations

Taking care of evacuees

259 life support counsellors have been assigned to social welfare councils in 23 municipalities throughout the prefecture (as of 2018.3.1)

In addition to taking care of elderly and preventing isolation, they are also actively involved in working to help with relieving residents' health worries.



Support for recovery of evacuees' livelihoods

The prefecture established "Livelihoods Recovery Support Centers" in 26 spots around Japan to help evacuees outside the prefecture collect information or get consultation for their return or

rebuilding of livelihoods in communities. The prefectural government is supporting households requiring continued evacuation among those from areas outside the evacuation-designated

zones with subsidy for rent of private

apartments.



Consultation Center in Saitama Prefecture





Mar.2013

Sep.2013

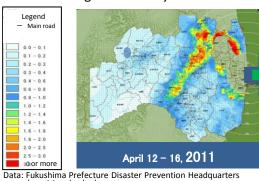
Mar.2018

Air radiation levels in the prefecture have significantly decreased compared to April, 2011. Environmental remediation excluding the difficult-to-return zone has been finished.

Transition of air radiation dose in Fukushima Prefecture

◆Radiation dose level map covering the whole area of the prefecture based on the monitoring mesh survey of environmental radiation by Fukushima Prefecture.

Transition of measurements(1)





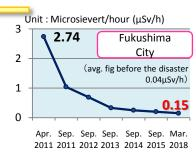
0.07

0.07

0.05

Data: Fukushima Prefecture Disaster Prevention Headquarters (provisional value) Transition of measurements(2)

April 20 –July 5, 2017



[Unit: µSv/h] Aizuwaka Iwaki **Fukushima** matsu City City City Pre-0.04 0.04-0.05 0.05-0.06 disaster Apr.2011 2.74 0.24 0.66 Sep.2011 1.04 0.13 0.18 Mar.2012 0.63 0.10 0.17 Sep.2012 0.69 0.10 0.10

0.46

0.33

0.15

2012 2013 2014

2015

2016

2017

0

10,000

20,000

Comparison to major cities [Unit: µSv/h] 0.07 0.05 Tokyo 0.15**Paris** 0.12 0.04 0.07 0.05 0.09 Aizuwakamatsu • Koriyama ukushima 0.10 0.03Daiichi NPS 0.07 2018.1.24 Data: Japan National Tourism Organization lwaki ※Figures shown on Fukushima map are as of 2018.3.1 http://fukushima-radioactivity.jp/

Decontamination Progress in Intensive Contamination Survey Area Situation of implementation <Special Decontamination Area> vs plan (As of 2018.2.28) The national government plans and conducts decontamination in **11** [Housing (number)] Planned 418.583 municipalities. 418,583 (100.0%) Ordered 418,583 (100.0%) Implem ented Intensive Contamination Survey Area 500,000 250.000 Each municipality plans and (Public Facilities (number) does decontamination work. The prefecture's 36 municipalities are designated Planned 11,958 Ordered 11,958 (100.0%) Graph of Housing implemented Implem ented 11,958 (100.0%) 450,000 400,000 5,000 350.000 10,000 300,000 Road (km) 250.000 Planned 18,802 200,000 150,000 Ordered 18,802 (100.0%) 100,000 50,000 Implem ented (99.9%) 18,778

0.09

0.09

0.07

◆Temporary Storage Site

*Total of 52 municipalities out of 59 in the prefecture

(Excluded 7 municipalities : Naraha Town, Tomioka Town, Okuma Town, Futaba Town, Namie Town, Katsurao Village litate Village where the whole areas are designated as special areas for decontamination)

*Total



5,995,220

Storage condition	Number of Site	Estimated storage volume (m³)
Temporary storage sites based on the decontamination plan	843	4,143,578
Others	15	752
Storage where it generated, such as house garden, factory site, school ground	137,266	1,850,890

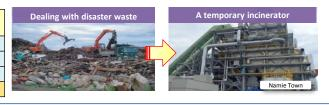
138,124




Disaster waste disposal

(As of 2017.12.31, Unit:1,000 tons)

Region	Generation estimated	Actual amount <a>	Amount having been dealt with (%:B/A)
Coastal	2,962	3,545	3,035 (85.6%)
Central	1,056	1,064	1,059 (99.6%)
Aizu	19	19	19 (100.0%)
Total	4,037	4,628	4,113 (88.9%)



◆Storage situation of contaminated waste



[Ken-chu (Central Region) Purification Center]



After the disaster, transportation of sludge was temporarily disrupted and storing volume increased in the facility. As a result of efforts to secure accepting facilities and volume reduction, we came in to complete incineration disposal for the volume reduction. We will continue to work with relevant organizations, such as the national government and municipalities for the securement of the accepting facilities of incinerated ash.

Landfill disposal of designated waste

Designated waste within the prefecture is being disposed of at the nationally designated landfill facility in Tomioka town. Designated waste includes rubble and other debris from regions where action has been taken for removal of contaminated waste, as well as specified waste which is 100,000 Bq/kg or lower.

Transportation of designated waste to landfill started from November 2017, and as of the end of February, 2018, 7,842 bags have been disposed of. The prefectural government inspects the sites and conducts environmental monitoring in order to ensure safety and security. These activities are based on the safety agreement between the national government, the prefectural government, Tomioka and Naraha Town. The results of the environmental monitoring are released on the internet.





Designated waste landfill disposal

Interim Storage Facility

◆ Situation of receiving of removed soil and development of facilities

For the transportation of removed soil into the interim storage facility, about the total of 714,000m was transferred from March, 2015 when the transportation started to late February, 2018, and transportation for 21 municipalities out of intended 52 has been completed. In FY2018 it is planned that 1.8 million m of waste will be disposed of from 31 prefectural municipalities. This is 3 times the amount disposed of in the previous financial year. Priority will continue to be made for disposing of waste which has been stored at schools.

Development of facilities is progressing in line with program objectives. The soil storage facility in Okuma town began operation on October 28, 2017 and construction is expected to begin from September 2017 at 5 other sites which will handle the expected transport volumes for 2018.

The prefectural government inspects the sites and conducts environmental monitoring in order to ensure safety and security. These activities are based on the safety agreement between the national government, the prefectural government, Tomioka and Naraha Town. The results of the environmental monitoring are released on the internet.





Fukushima Prefectural Centre for Environmental Creation

We have to quickly restore environment in Fukushima to create environment where citizens can live with peace of mind over the future. For that, we are conducting detailed environmental monitoring, research and information release as well as taking measures to help children learn about environment and radiation at the Information and Communication building, "Commutan Fukushima."





Fukushima Prefecture currently proceeding projects in cooperation with IAEA*

Projects include the review of decontamination technology used for rivers and lakes, and studying the movement of radioactive materials contained in wild animals.

*IAEA: International Atomic Energy Agency

lives

IAEA proposed project

O Decontamination in Fukushima

O Support for utilization of radiation monitoring data for drawing of easily understandable map

Our proposed projects

 O Project to review the decontamination technology for rivers, lakes and ponds
 O Behavioral survey of radionuclide in wild On-site inspection by IAEA experts



Situation of restoration and development of social infrastructure



Reconstruction work has begun for 98% of public works facilities, and 91% have already been completed. Currently the prefecture is focused on the tsunami affected area, and is aiming to complete reconstruction as soon as possible, while developing and strengthening roads and other infrastructure, and ensuring that recovery efforts proceed in a safe and secure manner.

ogress by construction site and by region

(As of 2018.2.28)

Construction site of public works	Number of sites to be assessed	Number of sites for construction		to be Number of sites for completion				Prospect for Completion
facilities for restoration	Intending for restoration work		(%)		(%)	Excluding Difficult-to- return zone		
Total	2,144	2,113	98%	1,963	91%			
River and sand erosion control	283	272	96%	250	88%	FY2020		
Coast	157	156	99%	121	77%	FY2020		
Road and bridge	807	797	98%	786	97%	FY2020		
Port and harbors	331	331	100%	321	97%	FY2017		
Fishing port	469	460	98%	388	82%	FY2020		
Sewage	3	3	100%	3	100%	Completed		
Park and urban facility	5	5	100%	5	100%	Completed		
Public housing	89	89	100%	89	100%	Completed		



<Progress inside the evacuation zones>

Number of sites to be assessed (sites intended for restoration work)

Niverban of sites	Number of		Number of		
Number of sites	starts	%	completion	%	
359	328	91%	245	68%	

[Including Tamura City, Minamisoma City, Katsurao Village, Kawauchi Village, Naraha Town, Namie Town, Kawamata Town, Iitate Village and Tomioka Town to which evacuation orders were lifted.]

Joban Expressway

<March 1, 2015 Completion>

- ◆Iwaki Chuo IC- Hirono IC, aiming expand to 4 lanes by the end of FY2020.
- ◆The NEXCO East Japan Co. announced that they are planning to install added lanes at 6 points between Hirono IC and Yamamoto IC to alleviate traffic congestion.
- Naraha Smart IC
 →FY 2018 to open Okuma IC
 FY2018 to open

Futaha IC →FY2019 to open

New roads for restoration are under construction

The prefecture is currently installing a road network in order to provide strong support for seriously damaged zones. The network is aimed to be completed by 2023, and will include 8 main routes covering the coastal region, in the areas surrounded by express and national highways.



JR Joban Line

Operation status as of Nov., 2017

- •Namie-Odaka Station < resumed in April 2017>
- •Tatsuta-Tomioka Station < resumed in Oct. 2017>
- •Tomioka-Namie Sta.<To resume in 1Q of 2020>

Substitute bus operation

•Tomioka-Namie Station 11 trips/day (Incl. Tomioka-Namie-Haranomachi Sta. 1trip)

Operation of wide area bus services in the evacuation zone

Operation starts in April, 2017

- Iwaki-Tomioka
- Funehiki(Tamura City)-Katsurao Funehiki(Tamura City)-Kawauchi
- Operation starts in Oct., 2017
- Kawauchi –Kamimisaka (Iwaki City) Minamisoma Fukushima City (via Fukushima Medical Univ.)

Operation to start in April, 2018 Tomioka -- Kawauchi

These services have been done with cooperation of bus operators and municipalities in the areas.

Agricultural and other facilities: situation of restoration and revitalization/damage status

		Agricultural management bodies (Resumption status of management)		Restoration construction of farmland and agricultural facilities
	* 4,725 ha	17,200 bodies	740 bodies	2,263 districts
Damage status	Area of farmland affected by tsunami following the Great East Japan	Management body affected by the Great East Japan Earthquake	Management body affected by the Great East Japan Earthquake	Districts that restoration needed
Situation of	2,542 ha	10,500 bodies	506 bodies	1,908 districts 1,721 districts
restoration and revitalization	Area of farmland available for resumption of agricultural management	Management body that resumed agricultural management	Management body that resumed fishing operation (including test fishing)	Restoration work Restoration wor started completed
Progress (%)	53.8%	61.0%	68.4%	84.3% 76.0%
Aggregated date	2017.4	2014.3	2017.6	2017.12

^{*} Area showing the damage status of farmland excludes evacuation-ordered and diverted areas from affected area

Health of citizens





The prefecture has implemented the 'Fukushima Health Management Survey' in order to protect the physical and mental health of citizens, and maintain and improve health in Fukushima into the future. The survey includes the estimation of citizens' radiation exposure and thyroid examinations.

Fukushima Health Survey



Basic Survey

Citizens residing in the prefecture as of March 11, 2011 (2,055,258 persons)

Self-administered questionnaires: 27.6% (As of 2017.6.30)

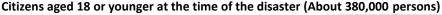
< Results of estimate on external exposure dose >

[566,773 respondents/ 2,055,258 subjects]

[All citizens surveyed] Ratio of dose from 0 to 2mSy accounts for 93.8% of all. *Estimate of external exposure dose for the 4 months from the nuclear accident (March-July2011)



Thyroid Ultrasound Examination



Primary Examination (April2011 to March2014)

Inspection to confirm the present situation of children who aged 18 or younger at the time of the disaster, about 300,000 were examined by March 2014.

Full-scale Examination (April2014 - present) The second inspection for the comparison with the primary inspection. The subjects will include infants born till April 1, 2012. The inspection will be conducted every 2 years with the subjects to the age of 20, and after 20 it will take place every



	(Unit: person, as of 2017.12.31)								
,	Judgen		Judgement Contents	Primary Ex	camination		xamination ound)	Full-scale E (2 nd r	xamination ound)
	Resu	llt .		Examinee	Portion(%)	Examinee	Portion(%)	Examinee	Portion(%)
J	udgement		No cysts/nodules	154,605	00.3	108,710	00.3	63,314	00.3
	Α	A 2	Nodules smaller than 5.0 mm / cysts smaller than 20 mm observed.	143,574	99.2	159,578	99.2	114,525	99.3
Ju	udgement		Nodules larger than 5.1 mm / cysts larger than 20.1 mm observed.	2,293	0.8	2,227	0.8	1,199	0.7
Ju	udgement	t C	Judging from the conditions of thyroid gland, the examinee is immediately required to take a secondary inspection.	1	0.0	0	0.0	0	0.0
			Primary Examination	V	Full-scale	Examination		Full-scale Ex	amination

Conducted: Apr 2011- Mar 2014

Conducted: Apr 2014- Mar 2016

Conducting: Apr 2016- Dec 2017

•Judgments B and C require the secondary examination. (Common in the advanced examination and full-scale examination) •Though a person's condition is diagnosed as being within the Judgment A2, he/she is determined to be the Judgment B if the condition of thyroid gland seems to be in need of the secondary examination. (Common in the advanced examination and full-scale examination) In the secondary examination, 116 examinees were found to be malignant or suspicious malignant. [102 had operation: 1 with benign node, 101 with thyroid gland cancer]

In the secondary examination (results were confirmed for 1,788 examinees), 71 examinees were found to be malignant or suspicious malignant. [52 had operation: 52 with

thyroid gland cancer

 In the secondary examination (results were confirmed for 573 examinees), 10 examinee was found to be malignant or suspicious malignant. [7 had operation: 7 with thyroid gland cancer]

Reference

Results of survey for findings on thyroid glands over three prefectures other than Fukushima Prefecture



Internal exposure examinations using whole body counters

Cumulative number of examinees (June 2011 – Dec 2017) 329,910 examinees

*The examination results have been below 1mSv since March 2012.

Results of	Examination>

Committed effective dose (internal exposure dose radiated within the body throughout one's lifetime)						
Below 1mSv* 1mSv 2mSv 3mSv						
329,884 examinees 14 examinees 10 examinees 2 examinees						

Free medical care for all citizens aged 18 or under



Fukushima has increased the age range for those eligible to received medical subsidies. This is part of an effort to support child-raising in the prefecture through creating an environment focused on child health, where it is easy to give birth to and raise children. As of October 2012, free medical care is provided to citizens aged 18 or younger.

Persons surveyed Aged 3 to 18: 4,365 examinees

Surveyed in 3 cities in Japan Hirosaki City, Aomori Pref. Kofu City, Yamanashi Pref. Nagasaki City, Nagasaki Pref.

Results of survey

[A1]1,853examinees (42.5%) [A2]2,468examinees (56.5%)

(A1+A2=99.0%) 44examinees (1.0%)

0examinees (0.0%)

Data: Released to press by the Ministry of the Environment

December 2016

Grand Open

Development of a hub for cutting-edge radiological research and medical care

Fukushima Global Medical Science Center

7 Functions

In order to protect the health of citizens into the future, Fukushima has developed a hub for cutting-edge radiological research and medical care.

- Radiation Medical Science Center for the Fukushima Health Management Survey Carrying out of the Fukushima Health Management Survey
- 2Advanced clinical research center
- Diagnostic imaging by cutting-edge medical device, such as PET/MRI 3Advanced medical treatment section → Earlier diagnosis and treatment of diseases by using the latest cutting
- ge medical technology
- **(4)**Education and personnel training section
- Development of workforce for the various centers, disaster responsive medical services and regional medical services

⑤Medical – Industry Translational Research Center

Support for the development of diagnostic and therapeutic medication, and joint research carried out through industry-academic overnment cooperation

©Thyroid and Endocrinology Center

General enquires regarding the treatment of thyroid gland and endocrine system diseases

THealth Promotion Center

Scientific support for the health promotion project being carried out by the prefectural government and municipalities



Fukushima Medical University (Fukushima City)

Situation of the agricultural, forestry, and fishery Industries

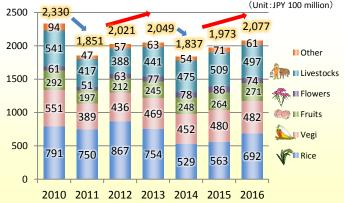




Production values for the agricultural, forestry, and fishing industries have decreased since March 11, 2011. The prefecture is putting the upmost effort into a variety of activities to revitalize the agricultural, forestry, and fishery industries, which will in turn contribute to helping rebuild the livelihoods of disaster-affected citizens. Activities include PR campaigns introducing qualities of Fukushima products along with the systems in place to ensure food security and safety.

Transition in the amounts of agricultural products produced in the prefecture

Amount of agricultural produce



*In terms of rice, crop acreage and yield increased after 2012, but in 2014 and 2015, the nationwide rice price sharply dropped and the rice output also significantly dropped in the prefecture, as well.

Forestry Industry

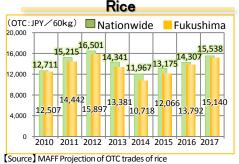


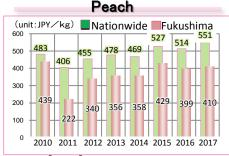
Marine Fisheries

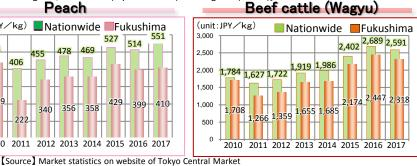


Transition of the price of agricultural products representative of Fukushima

[Production Volume in the nation in 2010, Rice: 4th highest, Peach: 2nd highest, Beef cattle (Japanese Beef): 10th highest (raised)]







Public relations for products that primary industries produced in the prefecture

In order to restore the reputation of Fukushima's products, the prefecture is carrying out a variety of PR activities to appeal a wide variety of delicious products that are safe and secure.

Fukushima prefecture setting its sights on expanding market opportunities for Fukushima Rice!

Fukushima has made agreements to aim to expand market opportunities for Fukushima rice in France and to increase the amount of rice exports to England.

These agreements were announced in the presence of Governor Uchibori in London, March, 2018.



Nihonbashi Fukushima-kan "MIDETTE" Remodeled and Reopened!

On December 1, 2017, Nihonbashi Fukushima-kan MIDETTE was reopened. Midette has been remodeled to better deliver information on tourism in Fukushima and raise awareness about the prefecture.

It now also features a promotional corner with information for those looking to move or buy a holiday home in Fukushima. The prefectural government will continue to use Midette as a base for promoting information about the prefecture, its tourism and its local

products.



Food safety and security efforts



In order to prevent distribution of food products containing radioactive substances exceeding the safety standard set by the government, farms are being decontaminated. Alongside this, the inspection system is being strengthened to ensure food safety. In particular all bags containing locally produced rice are required to undergo inspection before shipping.


In order to ensure the safe distribution of marine products obtained through trial fishing operations, the prefectures offers guidance to fishery cooperatives in regards to inspection technology, and are working with producers and distributors to establish an efficient inspection system.

Decontamination of farmland









Monitoring of Fukushima's agricultural, forestry and fishery products

Fukushima's primary products undergo monitoring inspection before being shipped. Any product that is found to exceed the safety standard is banned from being shipped based on the product type and produced area. Products being distributed are confirmed to be

Test results on all rice in all rice hags

(2017 8 22-2018 2 28)

Test results on all th	Le III all Tice bags		(2017.6.22-2016.2.26)	
Brown rice	Total No. of samples	No. of samples exceeding safety standard limits	Proportion of samples exceeding safety standard limits	Test results are released to the public.
Year 2017 production	Approx. 9.89million	0	0.00%	https://fukumegu.org/ok/co
Flow of the test	conveyor belt type of test equipment		電島県 (015-1年第2年) (116-1-11-11-11-11-11-11-11-11-11-11-11-1	The control of the co

◆Inspection* results		(2017.4.1-2018.2.28)
Classification	Total No. of samples	No. of samples exceeding standard limits	Proportion of samples exceeding standard limits
Vegetables & Fruits**	2,830	0	0.00%
Livestock products	3,814	0	0.00%
Cultivated edible plants & mushrooms	1,066	0	0.00%
Marine fishery products	7,680	0	0.00%
Fresh water farmed fish	68	0	0.00%
Wild edible plants & mushrooms	836	1	0.12%
Fresh water fishery products	677	8	1.18%
*Inspection: Fukushima prefecture is carrying o	ut these inspections b	oased on national guide	lines.

	Reference Safety standard limits for radioactive cesium (Unit: Bq/kg)						
,	Category	Japan	EU				
6	General foods	100	1,250				
6	Milk	50	1,000				
6	Infant foods	50	400				
6	Drinking water	10	1,000				

**Chestnuts from the designated sites (not sold since October 2012) are not included in fruits.

Trial Fishing conducted by the fishing industry

Fishermen in Fukushima Prefecture were forced to place a ban on coastal and trawl fishing; however the safety of certain species of fish has been confirmed based on over 50,000 items tested during monitoring inspections. Since April, 2017, the scope of trial fishing has been extended to all species of fish and shellfish except fish species under shipment ban (10 species).







All fish produced from the trial fishing that is planned to be sold undergoes inspection for radiation. The Fishery Cooperative Association set voluntary standards [50Bq/kg], stricter than that of the national government for the national standard of "General foods [100Bq/kg]" for catches to be sold through trial fishing, and conduct screening for radioactive substances.

Trial havesting of green laver seaweed in Matsukawaura bay, Soma City.

Data: Consumer Affairs Agency (Govt. of Japan)

In the wake of the Great East Japan Earthquake, Tsunami and nuclear accident farming and cultivation of Aonori seaweed (Green Laver) in Matsukawaura bay was self-restricted. However, this fishing season farming of Aonori seaweed was restarted as part of a trial and on February 5, 2018

approximately 750kg of seaweed was harvested for the first time since the disaster. The harvested seaweed was then sold by two operators in Soma City. Farming and harvesting operations are expected to continue until April of this year

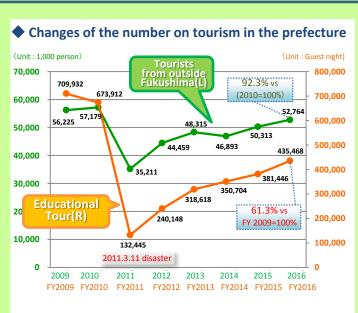


seaweed (Green Laver)





Working towards the Tokyo Olympic and Paralympic Games which are positioned as to support reconstruction, all citizens are united to promote tourism through improvement of hospitality, development of region-centered receiving system and honing of tourism elements.





Tourism promotion through event & other information

2020 Tokyo Olympic and Paralympic Games Promotional Council for Fukushima Revitalization has been established



Fukushima Plus 2020

Fukushima Fiesta in Yurakucho "Let's widen the circle of support!"



March 8, 2018 Yurakucho, Tokyo

On Thursday, March 8, 2018, "Fukushima Fiesta in Yurakucho - Let's widen the circle of support!" event took place at a square in JR Yurakucho Station. The event was held in collaboration with Fukushima's various municipalities as well as Ishikawa, Shiga, Hiroshima, Kumamoto and Oita prefectures (Fukushima has a strong relationship with these prefectures) and Tokyo. This event allowed Fukushima to show how strongly and actively it is pursuing revitalization within the prefecture and was a platform from which each of the participating prefectures could promote and sell locally produced products.

Fukushima prefecture is determined to stop the spread of harmful-rumors and prevent the fading awareness of the prefecture and the disaster through collaboration with relevant organizations.





June 10, 2018 Minanisoma City

On November 22, 2017 a Countdown Start Ceremony took place at JR Koriyama station to mark 200 days out from the National Tree-Planting Ceremony which will take place in Fukushima prefecture. At the Countdown Start Ceremony, GReeeeN, a local vocal group preformed their new song "Fuku aru shima" (Island blessed with fortunes). This song will be the theme song for the upcoming National-Tree Planting Ceremony. A countdown board for the ceremony was also unveiled. Fukushima will continue working hard to ensure the success of this event.





Kibitan Flower Stamp Rally, taking place all over the prefecture until September 23, 2018.

Flower Kingdom, Fukushima Kibitan Flower Stamp Rally 2018 is being held to spread of the word of the beauty of colorful flowers in full bloom. Collect stamps of famous flower spots in Fukushima, Tochigi and Ibaraki.

The 777th applicant will receive a wonderful gift! Applications can be found at service stations and tourism information centers. Please join in!

Charter flights to Fukushima Airport from Vietnam have



February, 2018 **Fukushima Air Port**

On February 18, 2018 the first of a series of charter flights began operating between Fukushima Airport and Vietnam. Approximately 2,000 people are expected to visit the prefecture by April via this new charter line. This deal is thanks to the governor's campaigning of the prefecture back in August of 2017. The prefecture is continuing to work on increasing international charter flights to the prefecture.







In 2016 shipment values for industries related to chemicals and communications equipment dropped. This was coupled with an overall drop since 2015. However, there has been a pattern since 2012 of increasing shipment values. When the entire prefectures shipments are taken into account, shipments have mostly recovered to pre-disaster levels.

In order to continue development of local industries, we will continue to support the operation and resumption of small to medium-sized businesses which form the core of regional economies, as well as secure employment opportunities through the promotion of company investment into the prefecture.

Changes in the shipment value of products (※)

Nationally, the shipment value recovered to levels exceeding the pre-disaster value observed in 2010. In 2014 Fukushima Prefecture had almost recovered to the pre-disaster level, and then slightly declined in 2015 compared to the previous year. However, in spite of that, an increasing trend is ongoing.

On the other hand, since 2011 the shipment value in Futaba County where residents were forced to evacuate due to the nuclear power accident has remained down around 10% of predisaster level. We think it is necessary for us to further promote revitalization in Futaba County and other evacuation-ordered areas as well as the coastal area.



** Total of annual shipment value of manufactured products, income of processing fee and other incomes of business establishments with 4 or more employees that belong to the manufacturing

(note) Those being temporarily closed or in preparation are not included

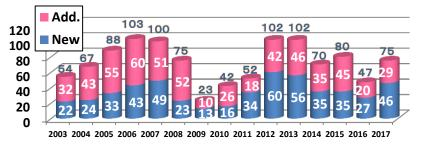
Fukushima business investment subsidy for revitalization of industries



Textile. Chemical mfg

utomobile related parts mfg.

Number of new and additional construction of factories



Subsidy to business investment for employment creation in the tsunami and nuclear disaster-affected areas

PY85.5 billion

We support companies that set up new factory or additional factory inside the prefecture. Those activate business and create jobs.

176 entities

(As of July 14, 2017)

2,437 jobs created (projection)

Subsidy for investment promotion for the support of self-help and return and the employment creation

6

In order to secure jobs for disaster-affected people and accelerate support for their independence and ability to return to the areas they evacuated from, we will support companies that are planning to newly or additionally build plants in the evacuation-ordered areas, and make efforts to create employment and cluster industries.

60 entities (As of Nov 10, 2017)

626 jobs created (projection)

Measures for restoration and revitalization of small and mid-sized enterprises(SMEs)as well as securing employment

1) Support for restoration of facilities and equipment					
Name of Subsidy	Applied Period	Allotted number			
Subsidized project for restoration and maintenance of group facilities including SMEs	FY2011- FY2016	389 groups + 3,837 companies Sum: JPY 116.8 billion			
Support project for restoration and revitalization of SMEs	FY2011- FY2016	3,940 cases Sum: JPY 8.9 billion			
Support project for resumption of businesses	FY2016	381 cases Sum: JPY 3.7 billion			

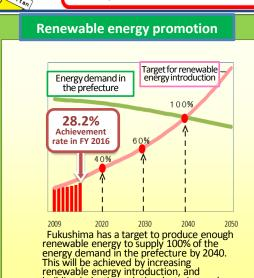
2) Support for financing Name of Project Applied Period Cases/ Sum Special fund for FY2011-21.368 cases/ Loans JPY359.7 Fukushima FY2016 Revitalization FY2011-909 cases/ Special fund for SMEs in special FY2016 Loans JPY 15.4 billion

3) Employment support projects				
Name of Project	Applied Period	Jobs created		
Emergency Job Creation Project	FY2011- FY2016	70,507 jobs		
Fukushima Support Project for Industrial Revitalization and Employment	FY2011- FY2016	28,149 jobs		

Development of hubs for research & development, and Industrial creation I



For the revitalization and recovery of Fukushima, it is necessary not just to restore things to how they were before the disaster, but create new, leading enterprises. Revitalization of the prefecture is currently being propelled by the development of hubs for R&D and industrial creation in a wide variety of fields.



building hubs through the clustering and

development of relevant industries

Strengthen ties with NRW, Germany

As part of the promotion of renewable energy and medical industry fields in the prefecture, we are promoting collaborations with overseas countries. We concluded a memorandum of understanding with the State of Nordrhein Westfalen, Germany in the fields of renewable energy and medicine in 2014,



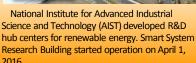
and since then we have been promoting business exchanges. We renewed the MOU in January, 2017 for cooperation of the renewable energy industries, and in August, 2017 for cooperation of the medical industries. As part of this an agreement was made to strengthen the support system for companies in both regions. When the governor visited Germany in January 2017, he met with influential figures of the state

government including the prime minister of NRW. They both committed to further strengthening cooperation between Fukushima Prefecture and NRW as well as deepening exchange between both regions. By utilizing the robust network with NRW, we will wholeheartedly support efforts by local companies for expanding market opportunities in Europe, Germany and throughout the world.



Renewable energy bases and projects in Fukushima prefecture









Shared electric power cable development project for Abukuma and Coastal area

Under Fukushima's plan for a new energy society the prefectural government is supporting the introduction of a 650 MW renewable energy power station in the Abukuma mountain range and coastal region as well as construction of a shared 75km long power line by using budgetary measures. It is hoped that the power station and power line will become a financial resource for the prefecture

part

Expected to start operation in FY2020

Hydrogen project as part of the renewable energy movement

There will be a demonstration of large scale hydrogen manufacturing using renewable energy, nyulogermanuacuming using reliewable energy, next generation hydrogen transportation and storage technology in Namie Town (Tanashio and Ukedo district). It will be up and running by 2020 with the plan of providing Fukushima-made hydrogen for the Tokyo Olympic and Paralympic Games Games.





Using a system for effective use of distributed energy by providing heat and B electricity with renewables, such as solar power and wind power and LNG for building of towns for revitalization.

A Shinchi Town Soma City Namie Town Katsurao Village Naraha Town

Fukushima Floating Offshore Wind Farm **Demonstration Project**



"Fukushima Shimpu" 7MW (Height: 189m) in Operation

Operations are in progress to verify the safety, reliability, and economic efficiency of floating offshore wind farm systems.
The aim is to build a R&D hub, and cluster the wind power industry. <Operation start -month> [1st stage] 2MW system / Nov 2013 [2nd stage] 7MW system / Dec 2015 5MW system / Feb 2017

Green Energy Aizu, Biomass Power Station Operating



Aizuwakamatsu City





Fukushima Innovation Coast Framework

Fukushima Innovation Coast Framework aims to create a new industrial base in the coastal region in order to revitalize industries affected by the Great East Japan Earthquake, Tsunami and nuclear disaster.

Construction of hubs for research and development

Fukushima Robot Test Field

This is an unprecedented research and development hub where R&D, demonstrative tests, performance assessments and operational training for use of robot and drones for land, sea and air will take place.



Construction of an Aerialdrone Area; Infrastructure inspection and disaster response area; On-water and under water robot area: and R&D infrastructure area is planned at a site extending 1,000 m east-west and 500 m north-south in Minamisoma City's Revitalization Industrial Park. There are also plans to construct a runway for long distance flight tests in Namie town's Tanashio Industrial Park.

International Decommissioning Joint Research Center. International Joint Research
Building



Opened in April, 2017

Okuma Analysis and Research Center (Laboratory for analysis and research of radioactive substances)



Naraha Remote Technology Development Centre (mock-up Centre)



Opened in April, 2016

Education & promotion of industrial cluster

Education and fostering of human resources so that the next generation will be able to bear the burdens of the future and promote the industrial cluster





Technical Academy



Increase of non-resident population to regions along with increased visitors



Receiving study tours



Promotion of development of the environment



Joban Kotsu **Bus operation** Co. started Iwaki-Tomioka in April 2017.

Futaba Revitalization Clinic

Medical services started in February, 2016

Naraha Town





East Japan Earthquake. Tsunami and Nuclear Disaster



Construction of







NEDO(New *NEDO(New Energy and Industrial Technology Development Organization)

Research & development hubs in Fukushima Prefecture

Medical - Industry Translational Research Center (Radiation Medical Science Center)



In order to serve as a bridge between the medical and industrial fields, the center acts as a hub to promote the creation of reagents, therapeutic, and diagnostic drugs used mainly for cancer treatment.

Fukushima Medical Device Development Support Centre



The center is established to provide comprehensive support for medical devices from development to commercialization. Support includes safety assessment using large animals, and machine operation training for medical personnel

Fish Nursery Research and **Production Facility**

Soma City



Rehabilitation and development of hubs for investigation and research for the promotion of fisheries industry in the prefecture

Aizu University Revitalization Support Centre (Advanced ICT Laboratory)



The prefecture is making efforts to help clustering and foster human resources for businesses that are using ICT to promote regional industry. The support center is part of plans to install an R&D hub that will lead to cutting-edge ICT research, and the creation of new ICT industries.

Hama Agricultural Regeneration Research Centre



Development of hubs for the resumption of agricultural operation and rehabilitation of agriculture in evacuation

The Revitalization Plan and FY2018 budget

The Fukushima Revitalization Plan (the 3rd edition)

Digest version is available on http://www.pref.fukushima.lg.jp/site/portal-english/rev-plan-3.html

Fukushima Prefectural Govt. Budget for Fiscal Year 2018 (April 2018-March 2019)

JPY1, 447. 2 billion

Incl. East Japan Earthquake and nuclear disaster portion: 617.8 billion

Acceleration project for evacuation area

JPY67 billion

Building of towns based on the hub of revitalization, strengthening of wide-area infrastructure, promotion of wide-area cooperation, reconstruction of system for provision of medical care, recovery of industry and jobs, promotion of Innovation Coast Concept, fostering of human resource for the future

Rebuild towns, connect people

Project to counte harmful rumors and to preserve remembrance of the disaster

JPY18.7 billion

Recovery and opening up of market channel of our products, such as primary products; promotion to increase tourists and recovery of educational tours; Release of accurate information to the rest of Japan and the world; Promotion taking the opportunity of Tokyo Olympic Game and Paralympic Game

Town-building for revitalization and exchange network basis strengthening

Promotion of town-building for tsunami-affected areas, development of traffic infrastructure, counter-measures for disaster reduction and prevention.

JPY 135.5 billion

Living in peace and security

Assistance for rebuilding livelihoods

Assistance for evacuees, measures for returning of evacuees to their homes, rebuilding of livelihoods after returning. Fulfillment of a support system for evacuees

JPY 30.9 billion

JPY

124.7

billion

Promotion of decontamination, securing of food safety, disposal of waste, Promotion of research at the **Environmental Creation** Center, Safety surveillance for decommissioning

Protecting the physical and mental

health of citizens

Maintenance and promotion of citizens' health, reconstruction of regional medical services, development of systems providing cutting edge medical service and mental care for the disaster affected residents

Fostering the next generation project

Development of the best environment in Japan for people to give birth and raise children, human resources who remain viable, and workforces who are responsible for the future industry

JPY 22 billion



21.3 billion



Work in your hometown

Primary industry revival

Measures to provide safety and peace of mind, recovery of agricultural, forestry and fisheries industries and response for reorganization of designated areas

72.8 billion

SMEs revitalization

Vitalization of SMEs in the prefecture, promotion of business investment



JPY 93.3 billion

New industry creation

Promotion of renewable energy, clustering of medical and welfare devices clustering of robotics industry

JPY 40.1 billion

Countermeasures against depopulation and aging

Building of a prefecture where people can comfortably live, work, give birth and raise children; elderly people can easily live and youths and women can actively join the social activities.

billion

JPY

55.7





Topics

MIRAI 2061, a movie illustrating the hopes of Fukushima (watchable now)



On February 19, 2018, the musical short movie "MIRAI 2061" was released. The musical takes place in Fukushima 50 years after the Great East Japan Earthquake, Tsunami and nuclear disaster with both the protagonist (Hikari) and her granddaughter looking back at half of her life.

The movie portrays the unchanging life force and connection passed on from grandmother to mother, and mother to daughter as well as the changes each of them experience over their lives.

The short movie features the actress Nana Seino and the Fukushima born Toshiyuki Nishida alongside dancers which are part of a dance team working actively in Fukushima. Please see the movie at the URL MIRAI2061 below.

3.11 Fukushima Memorial Ceremony in prayer for revitalization

On March 11, 2018, just 7 years after the disaster, "Fukushima Memorial Services to commemorate the Anniversary of the 7th Great East Japan Earthquake" were held at Fukushima Prefectural Culture Center in Fukushima

The ceremony was attended by overseas guests and relevant people from both inside and outside of the prefecture. After the ceremony the general public were able to pay their respects to the victims of the disaster by offering

In the evening, candle night events were held in 5 areas throughout the prefecture. Visitors lit 10,000 candles and laid them to express sympathy and renew determination



Holding of the 3rd Overseas Fukushima Kenjinkai Summit

In November, 2017, the 3rd Fukushima Overseas Kenjinkai Summit was held. It was attended by presidents from 26 Fukushima Kenjinkáis in 17 countries from around the world.

Attendees had the opportunity to see the current state of revitalization and recovery in Fukushima with their own eyes and declared their commitment to continue to support Fukushima; work to stop the spread of harmful-rumors about the prefecture; promote Fukushima products and help increase exchange between Fukushima and the rest of the world in a declaration of support.



J-Village Restart of partial operation



J-Village which had operations put on hold due to the nuclear disaster is set restart part of its operations from July 28, 2018. The prefectural government will make use of J-Village as a symbol of revitalization to centralize and promote soccer and other sports as well as work to stop the spread of harmful-rumors generated in the wake of the nuclear disaster. J-Village will be an important platform from which the prefecture will be able to show the rest of Japan and the world its strong progress towards revitalization.



Diplomats' Study Tour in Fukushima Prefecture

Fukushima prefecture held the Diplomats' Study Tour from January 31 to February 1, 2018 (2days), inviting foreign ambassadors and diplomats working at embassies in Japan to visit Fukushima so that they could see

the efforts being made for revitalization within the prefecture and learn about the prefecture's many attractive qualities. 24 diplomats including 10 ambassadors to Japan participated in the tour.

They visited Commutan Fukushima, LNG Base of Soma Port and JAEA Naraha Remote Control Technology Center, deepening their understanding of radiation, the post tsunami reconstruction progress and the advanced measures which are being put in place. They also learned about the deliciousness and a bundance of Fukushima food through strawberry picking and meals made using Fukushima ingredients.





UCL Fukushima Study Tour

Fukushima Prefecture has signed a MOU with the University College of London (UCL is one of the top ten universities in the world) and is now working with them to plan exchange and communication activities. As one of the cooperative projects, 11 students and professors visited the prefecture from January 15 to 19, 2018, and learned about the revitalization progress along with exchanging opinions with the governor and talking with the people of the prefecture.



They are expected to publicize the outcome of the tour and attractions of Fukushima at report meetings after returning to UK.

Fukushima Prefecture outlines



Basic Data

- O Capital: Fukushima City
- O Population: 1,874,232 (March 2018)
- O Area: *13,783km²
 - *Evacuation designated zones: 371km²(March 2018)

Access

- O Roughly 200km away from Tokyo
- O JR Tohoku bullet train
 - Tokyo-Koriyama JR Station 80 min
 - •Tokyo-Fukushima JR Station 90 min
- O NEXCO Highways
 - Tohoku expressway
 - Joban expressway
 - Ban-Etsu expressway
- O Fukushima Airport
 - Fukushima Airport <->Itami(Osaka)
 - Fukushima Airport<->New Chitose (Hokkaido)



Steps for Revitalization in Fukushima the latest version is available on http://www.pref.fukushima.lg.jp/site/portal/ayumik-1.html









Fukushima Prefectural Government

Address :2-16 Sugitsuma-cho, Fukushima City, Japan

Telephone: (+81) 24-521-1111

 $E\text{-}mail: sougoukeikaku@pref.fukushima.lg.jp}$